

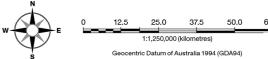
Information

Whilst every care is taken to ensure the accuracy of this product, neither the Torres Shire Council or the State of Queensland make any representations or warranties about its accuracy, reliability, completeness or suitability for any particular purpose and disclaims all responsibility and all liability (including without limitation, liability in negligence) for all expenses, losses, damages (including indirect or consequential damage) and costs that may occur as a result of the product being inaccurate or incomplete in any way or for any reason. All data depicted on this map has been sourced from either the Torres Shire Council or the State of Queensland from the latest datasets available at the time of map compilation. Crown & Council Copyright Reserved.

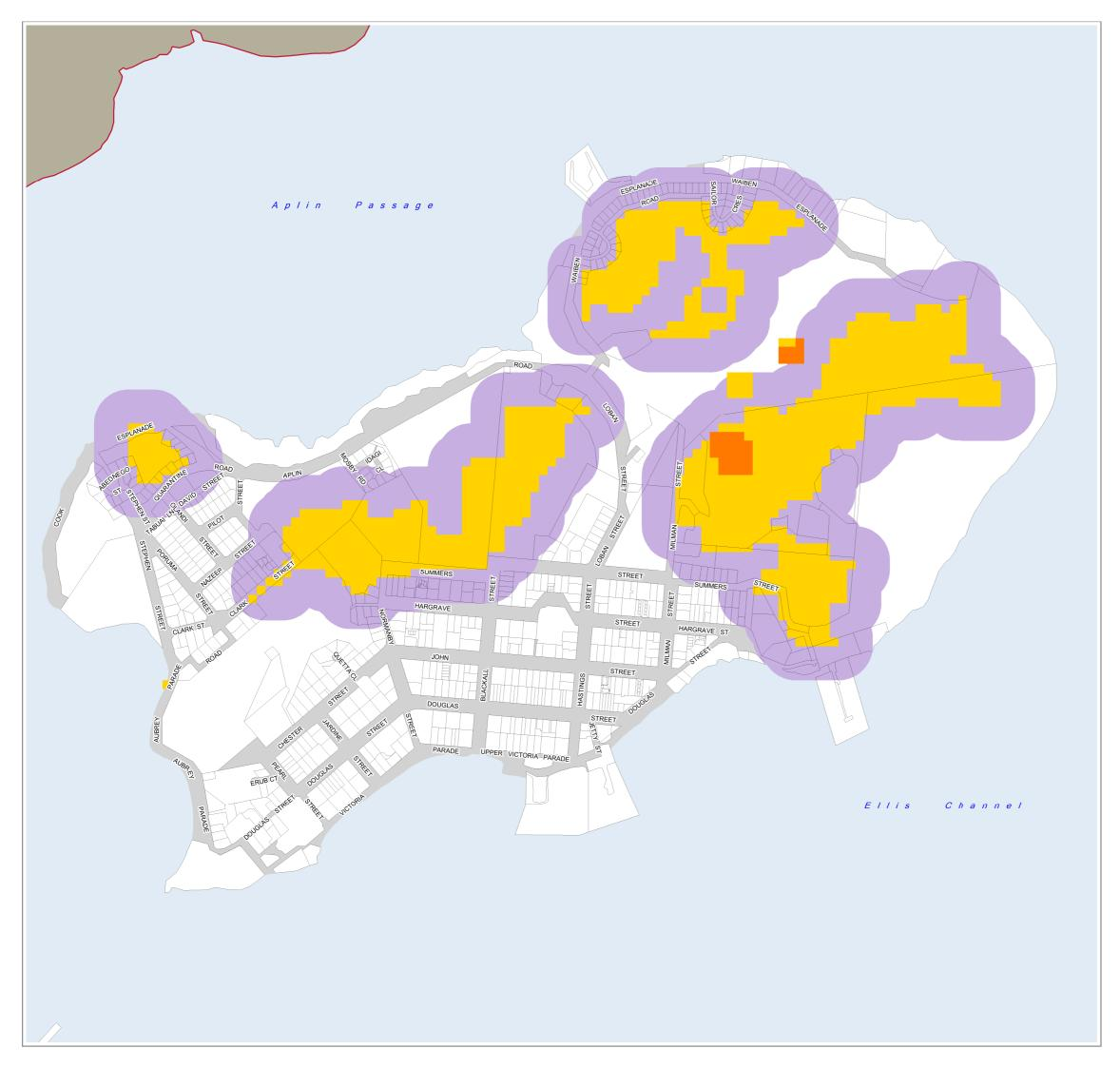
Map compilation date: January 2020.

Note

Where information on the map is obscured by text or other map elements contact Torres Shire Council for a determination.



Overlay Map-Bushfire Hazard Overlay Index Map





Bushfire Hazard

Very High Potential Bushfire Intensity
High Potential Bushfire Intensity
Medium Potential Bushfire Intensity
Potential Impact Buffer (100 metres)

Other Elements

Cadastre
Ocean/Waterbody/Watercourse
Road
Torres Shire Boundary
Area Outside Torres Shire

Data Source

The Bushfire Hazard datasets depicted on this map has been sourced from: Cardno 2020.

Publication date: 18/05/2020.

Information

Whilst every care is taken to ensure the accuracy of this product, neither the Torres Shire Council or the State of Queensland make any representations or warranties about its accuracy, reliability, completeness or suitability for any particular purpose and disclaims all responsibility and all liability (including without limitation, liability in negligence) for all expenses, losses, damages (including indirect or consequential damage) and costs that may occur as a result of the product being inaccurate or incomplete in any way or for any reason. All data depicted on this map has been sourced from either the Torres Shire Council or the State of Queensland from the latest datasets available at the time of map compilation. Crown and Council Copyright Reserved.

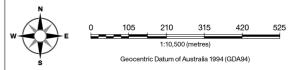
Map compilation date: July 2020.

Note

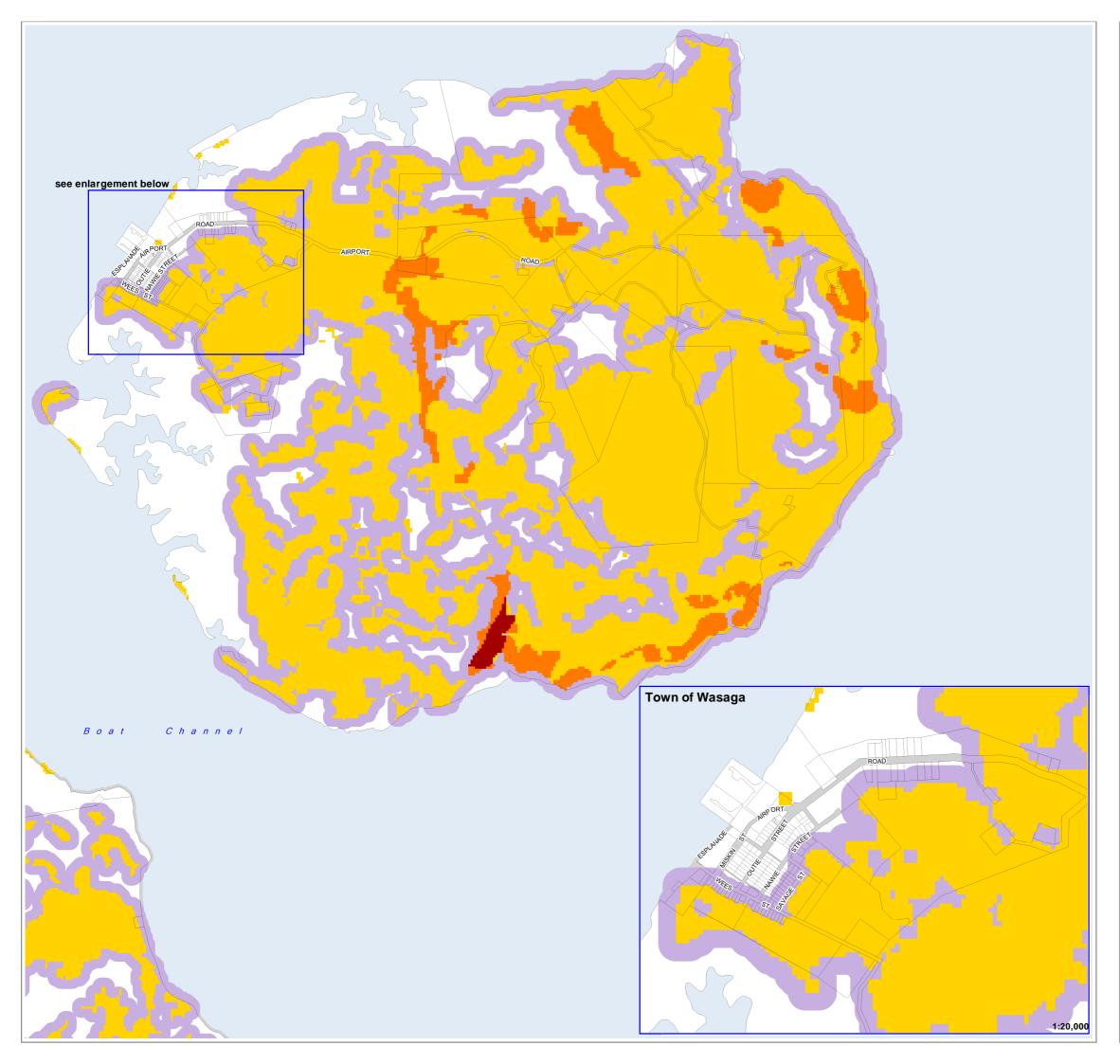
Where information on the map is obscured by text or other map elements contact Torres Shire Council for a determination.

Map Index

Refer to Overlay Map OM-300 for the Bushfire Hazard Overlay Map Index.



Overlay Map-Bushfire Hazard Overlay Thursday Island





Bushfire Hazard

Very High Potential Bushfire Intensity
High Potential Bushfire Intensity
Medium Potential Bushfire Intensity
Potential Impact Buffer (100 metres)

Other Elements

Cadastre
Ocean/Waterbody/Watercourse
Road
Torres Shire Boundary
Area Outside Torres Shire

Data Source

The Bushfire Hazard datasets depicted on this map has been sourced from: Cardno 2020.

Publication date: 18/05/2020.

Information

Whilst every care is taken to ensure the accuracy of this product, neither the Torres Shire Council or the State of Queensland make any representations or warranties about its accuracy, reliability, completeness or suitability for any particular purpose and disclaims all responsibility and all liability (including without limitation, liability in negligence) for all expenses, losses, damages (including indirect or consequential damage) and costs that may occur as a result of the product being inaccurate or incomplete in any way or for any reason. All data depicted on this map has been sourced from either the Torres Shire Council or the State of Queensland from the latest datasets available at the time of map compilation. Crown and Council Copyright Reserved.

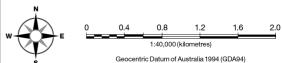
Map compilation date: July 2020.

Note

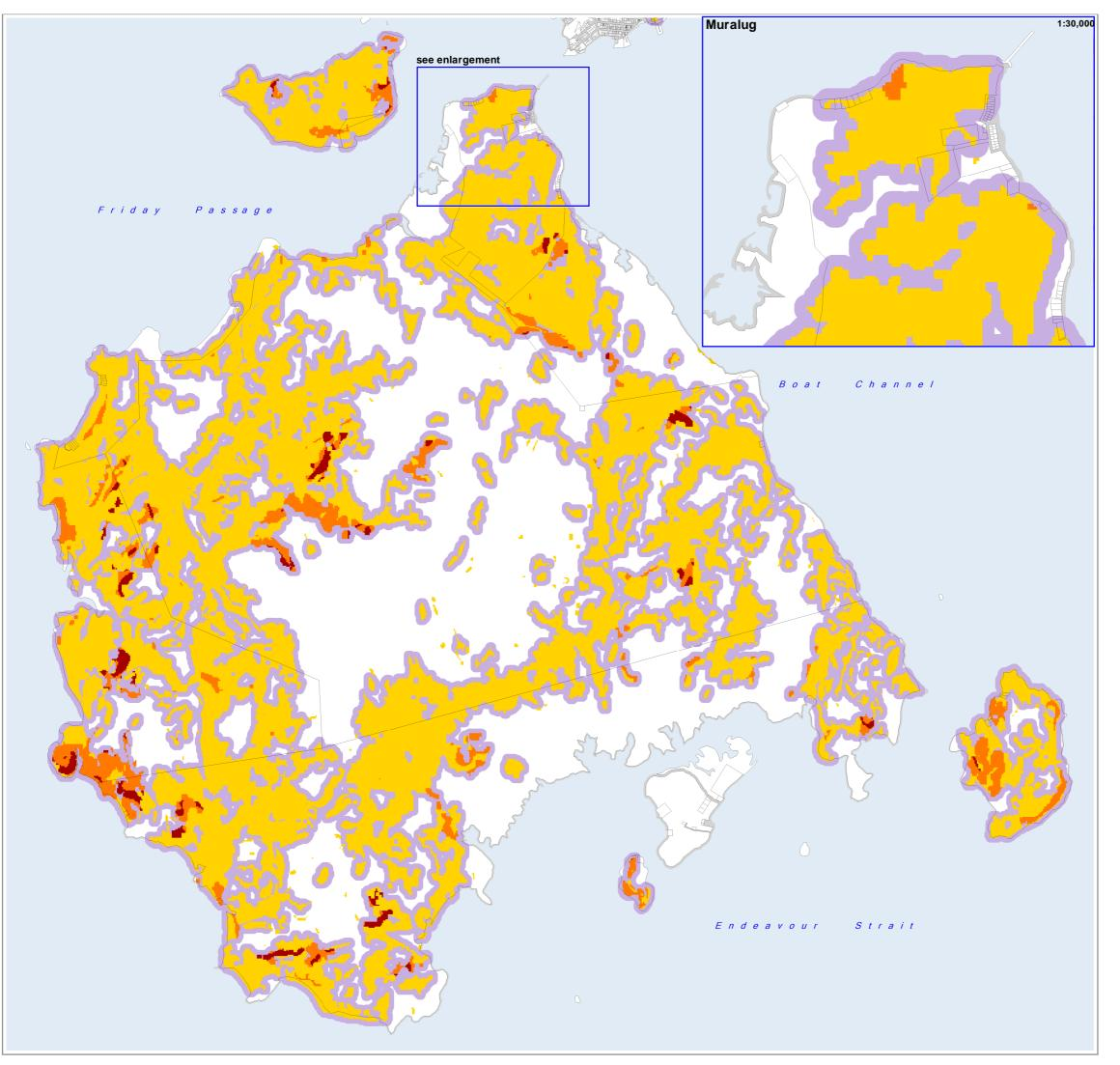
Where information on the map is obscured by text or other map elements contact Torres Shire Council for a determination.

Map Index

Refer to Overlay Map OM-300 for the Bushfire Hazard Overlay Map Index.



Overlay Map-Bushfire Hazard Overlay Horn Island





Bushfire Hazard

Very High Potential Bushfire Intensity
High Potential Bushfire Intensity
Medium Potential Bushfire Intensity
Potential Impact Buffer (100 metres)

Other Elements

Cadastre
Ocean/Waterbody/Watercourse
Road
Torres Shire Boundary
Area Outside Torres Shire

Data Source

The Bushfire Hazard datasets depicted on this map has been sourced from: Cardno 2020.

Publication date: 18/05/2020.

Information

Whilst every care is taken to ensure the accuracy of this product, neither the Torres Shire Council or the State of Queensland make any representations or warranties about its accuracy, reliability, completeness or suitability for any particular purpose and disclaims all responsibility and all liability (including without limitation, liability in negligence) for all expenses, losses, damages (including indirect or consequential damage) and costs that may occur as a result of the product being inaccurate or incomplete in any way or for any reason. All data depicted on this map has been sourced from either the Torres Shire Council or the State of Queensland from the latest datasets available at the time of map compilation. Crown and Council Copyright Reserved.

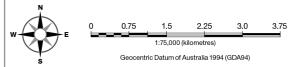
Map compilation date: July 2020.

Note

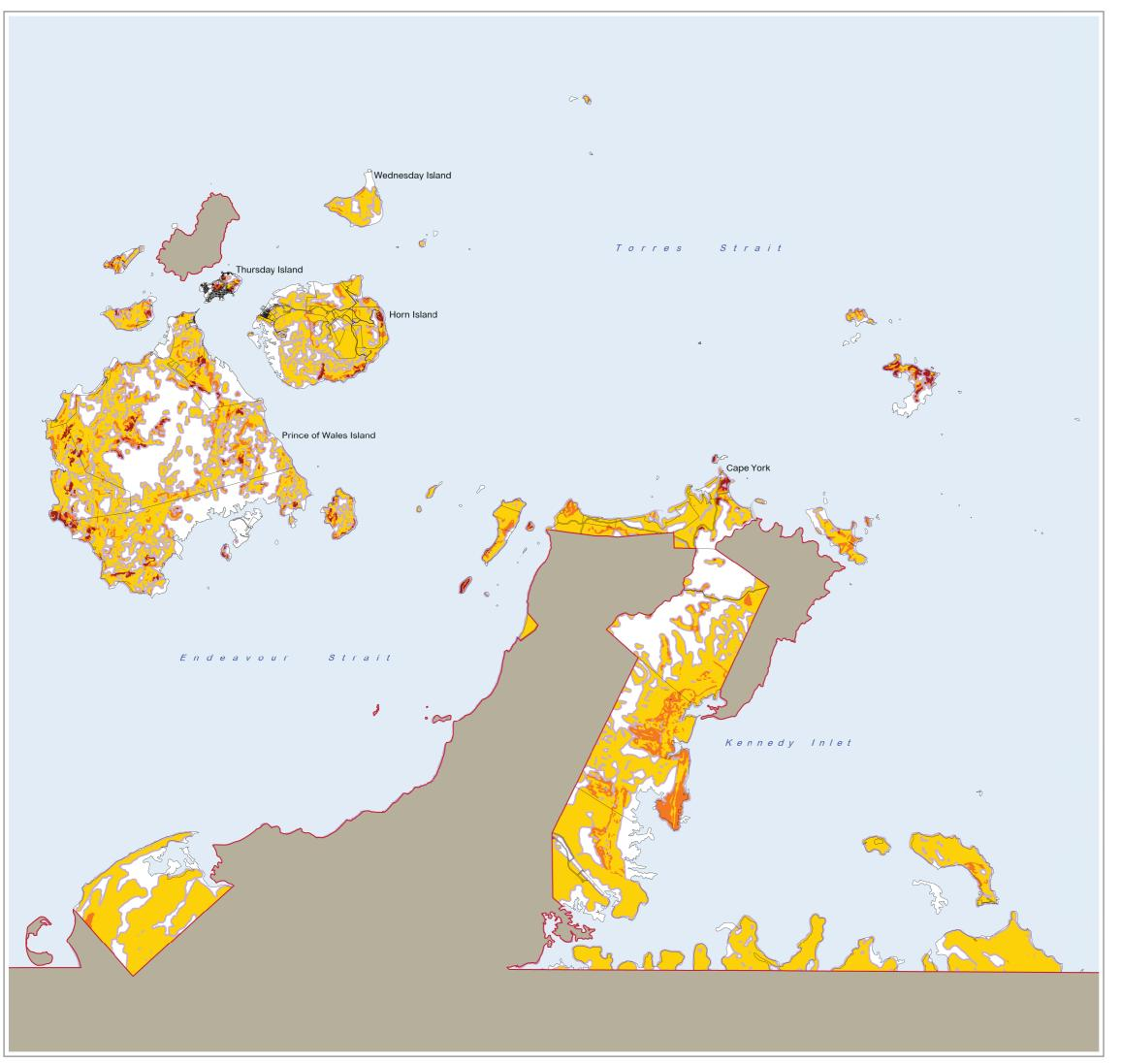
Where information on the map is obscured by text or other map elements contact Torres Shire Council for a determination.

Map Index

Refer to Overlay Map OM-300 for the Bushfire Hazard Overlay Map Index.



Overlay Map-Bushfire Hazard Overlay Prince of Wales Island





Bushfire Hazard

Very High Potential Bushfire Intensity
High Potential Bushfire Intensity
Medium Potential Bushfire Intensity
Potential Impact Buffer (100 metres)

Other Elements

 Cadastre
Ocean/Waterbody/Watercourse
Road
Torres Shire Boundary
Area Outside Torres Shire

Data Source

The Bushfire Hazard datasets depicted on this map has been sourced from: State of Queensland (Queensland Fire and Emergency Services) 2018. Data used: Bushfire Prone Area - Cape York. Publication date: 15/07/2015.

Information

Whilst every care is taken to ensure the accuracy of this product, neither the Torres Shire Council or the State of Queensland make any representations or warranties about its accuracy, reliability, completeness or suitability for any particular purpose and disclaims all responsibility and all liability (including without limitation, liability in negligence) for all expenses, losses, damages (including indirect or consequential damage) and costs that may occur as a result of the product being inaccurate or incomplete in any way or for any reason. All data depicted on this map has been sourced from either the Torres Shire Council or the State of Queensland from the latest datasets available at the time of map compilation. Crown & Council Copyright Reserved.

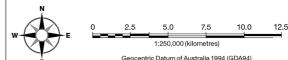
Map compilation date: January 2020.

ap compliation dator variat

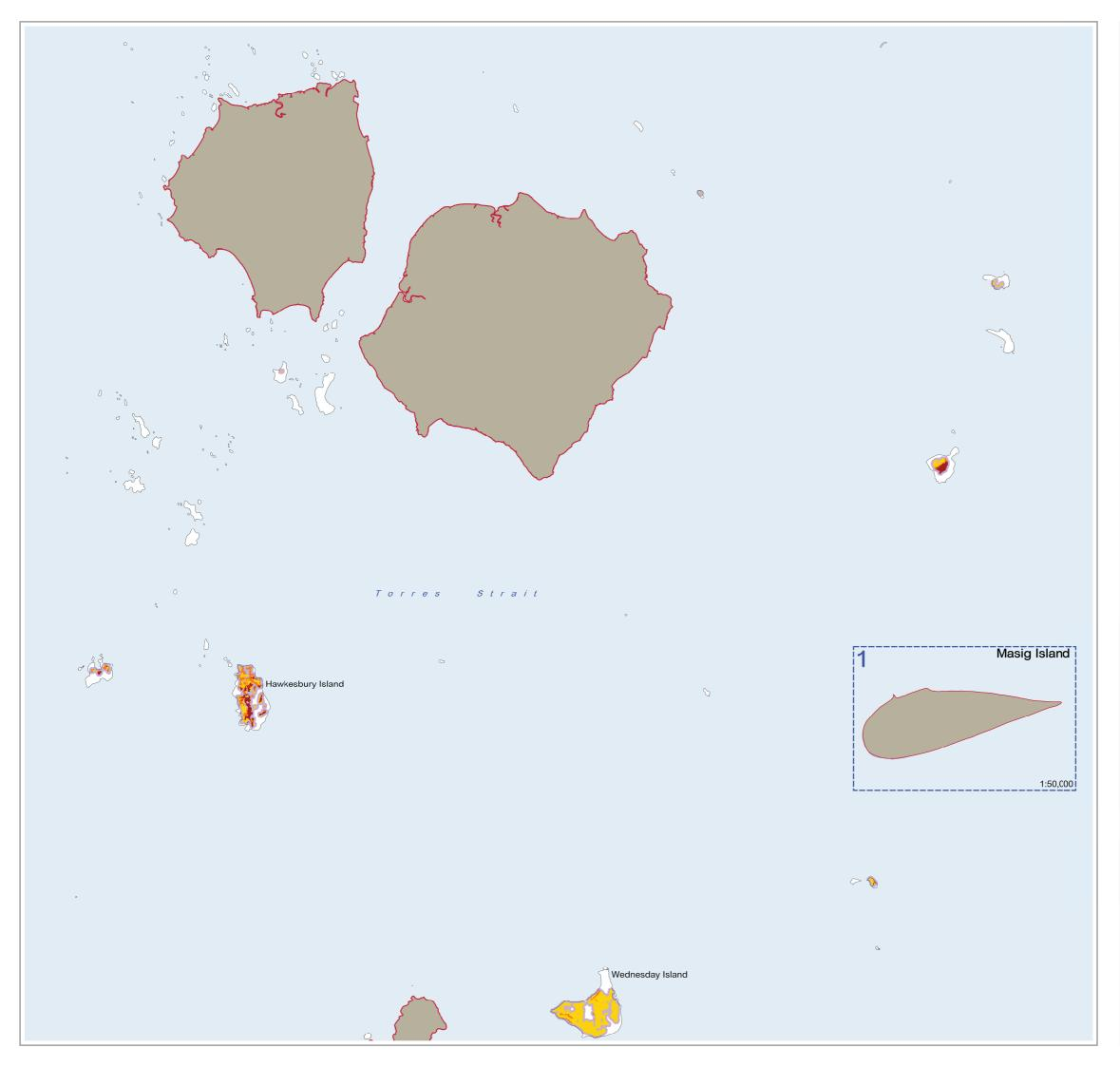
Where information on the map is obscured by text or other map elements contact Torres Shire Council for a determination.

Map Index

Refer to Overlay Map OM-300 for the Bushfire Hazard Overlay Map Index.



Overlay Map-Bushfire Hazard Overlay Southern Region





Bushfire Hazard

Very High Potential Bushfire Intensity
High Potential Bushfire Intensity
Medium Potential Bushfire Intensity
Potential Impact Buffer (100 metres)

Other Elements

Cadastre
Ocean/Waterbody/Watercourse
Road
Torres Shire Boundary
Area Outside Torres Shire

Data Source

The Bushfire Hazard datasets depicted on this map has been sourced from: State of Queensland (Queensland Fire and Emergency Services) 2018. Data used: Bushfire Prone Area - Cape York. Publication date: 15/07/2015.

Information

Whilst every care is taken to ensure the accuracy of this product, neither the Torres Shire Council or the State of Queensland make any representations or warranties about its accuracy, reliability, completeness or suitability for any particular purpose and disclaims all responsibility and all liability (including without limitation, liability in negligence) for all expenses, losses, damages (including indirect or consequential damage) and costs that may occur as a result of the product being inaccurate or incomplete in any way or for any reason. All data depicted on this map has been sourced from either the Torres Shire Council or the State of Queensland from the latest datasets available at the time of map compilation. Crown & Council Copyright Reserved.

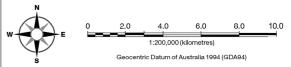
Map compilation date: January 2020.

Note

Where information on the map is obscured by text or other map elements contact Torres Shire Council for a determination.

Map Index

Refer to Overlay Map OM-300 for the Bushfire Hazard Overlay Map Index.



Overlay Map-Bushfire Hazard Overlay Northern Region